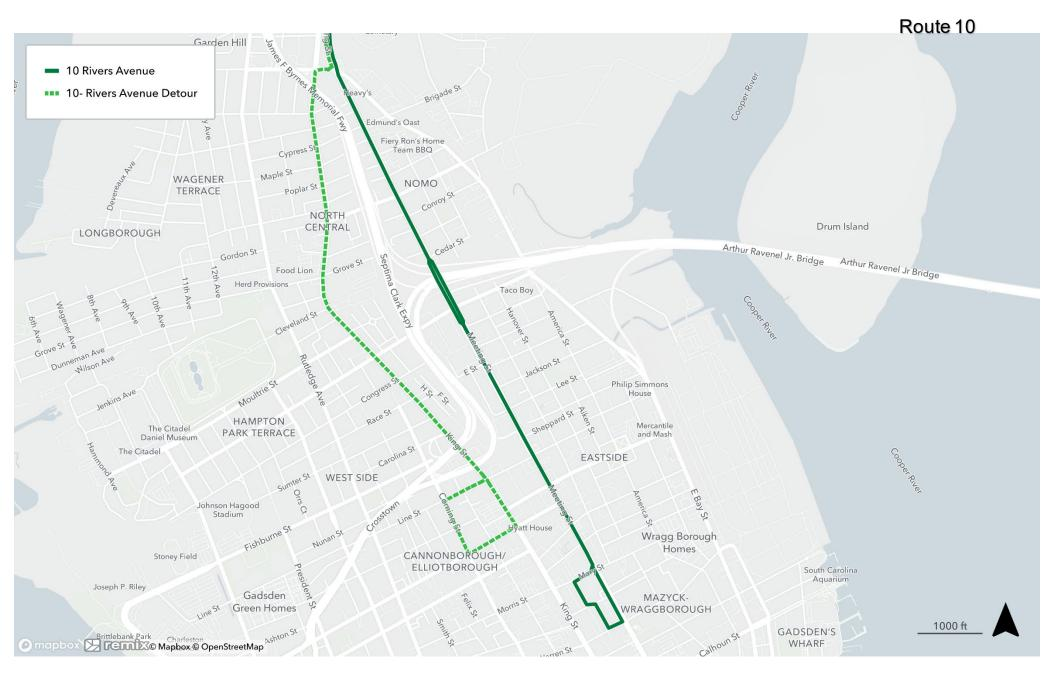
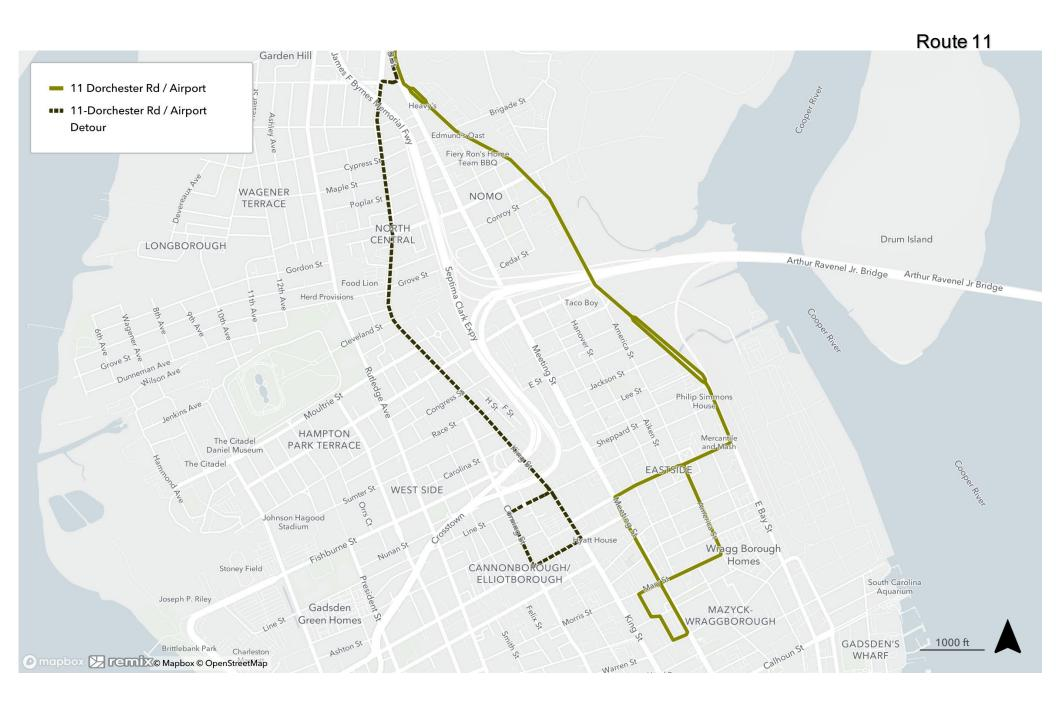
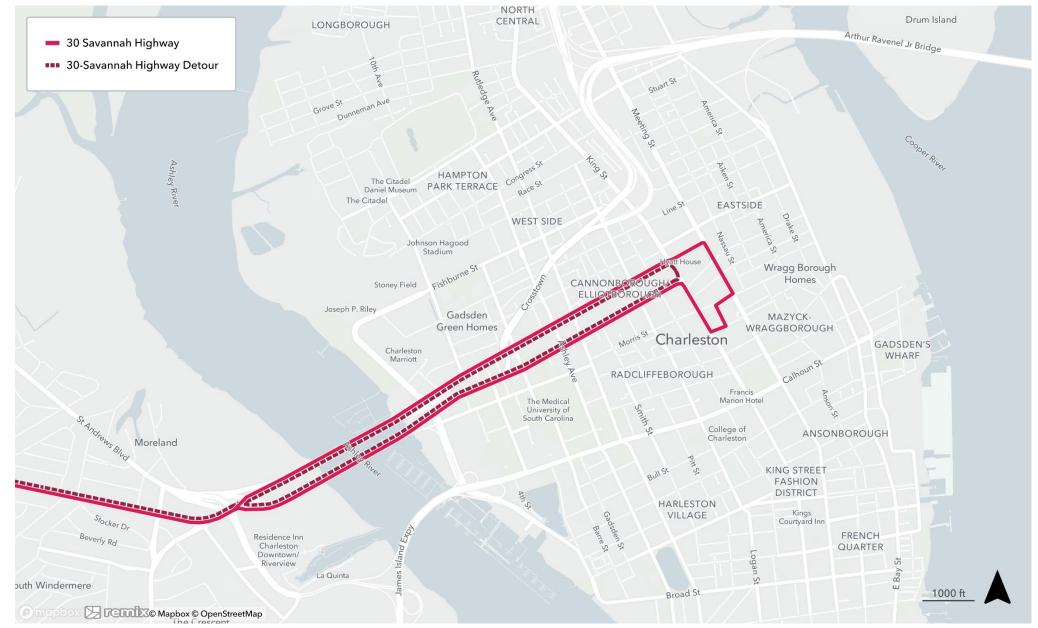
2025 Bridge Run - Day of detours

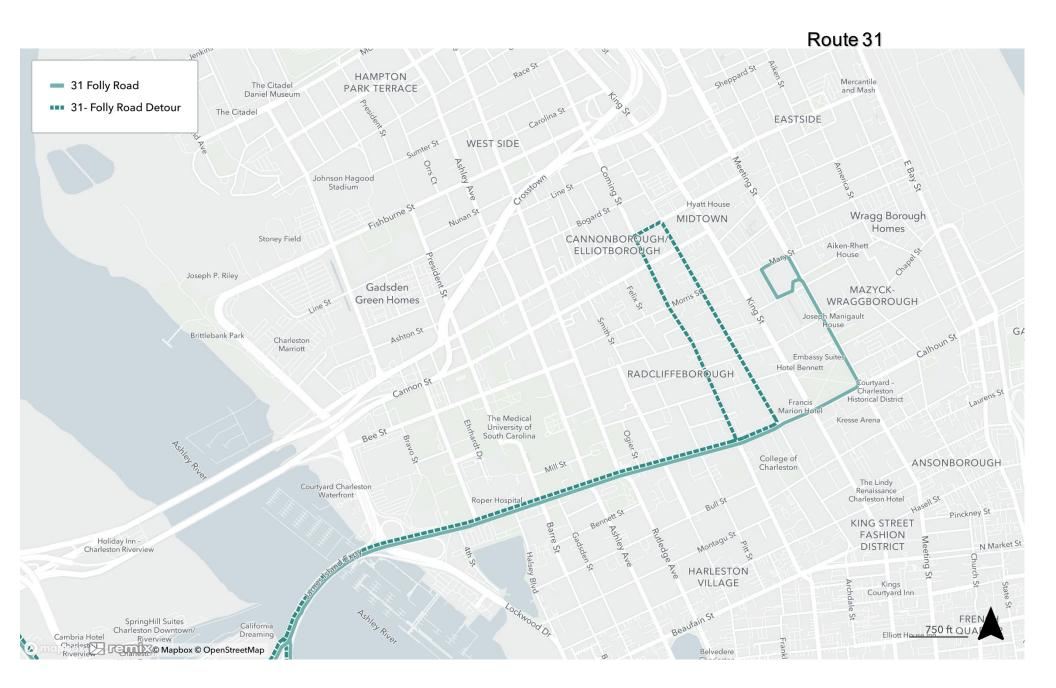
Effective 04.05.25











Route 33 8 unter St WEST SIDE 33 St. Andrews / Ashley River Orrs Ct Ashley E Bay St eeting St. Coming St. Rd hnson Hagood Crosstown Line St Stadium Ave === 33-St. Andrews / Ashley River S Hyatt House Fishburne St S Rd Detour woolfe. Nunan St ST Bogard Wragg Borough MIDTOWN Homes Stoney Field CANNONBOROUGH/ Aiken-Rhett ELLIOTBOROUGH House president St chap Can Joseph P. Riley Gadsden 20 MAZYCK-Felix Hagood Allway St Line St WRAGGBOROUGH King St. S Allway St S Joseph Manigault Smith ouse Ne Ashton St Brittlebank Park Calhoun St S Charleston Marriott Warren St **Embassy Suites** Hotel Bennett RADCLIFFEBOROUGH Cannon St Vanderhorst St Courtyard -Charleston Historical District Francis Marion Ho The Medical University of South Carolina Kresse Arena EhrhardtDr Bee St Ogier St Bravo Pshley Rive S College of Sottile Theater Charleston Mill St ANSONI Courtyard Charleston Waterfront Hasell St Bull St Roper Hospital Wentworth St Hilton Garden Inn Charleston Waterfront/ ett St Downtown KING STREET Barre St Ashley Ave Rutledge Ave FASHION Gadsde Montagu DISTRICT Pitt Ath St The Museum S Halsey Blvd at Market Hal HARLESTON VILLAGE Kings Courtyard Inn 500 ft Lockwood + e Ashler S ufain St ComiX© Mapbox © OpenStreetMap ring Hill Suites

2 40 Mt Pleasant Circulator

4 Route 40 (Mt Pleasant to Charleston)

